Metro 2028 Games Mobility Concept Plan Bus-Only Lane Evaluation and Phasing




April 2025





Agenda

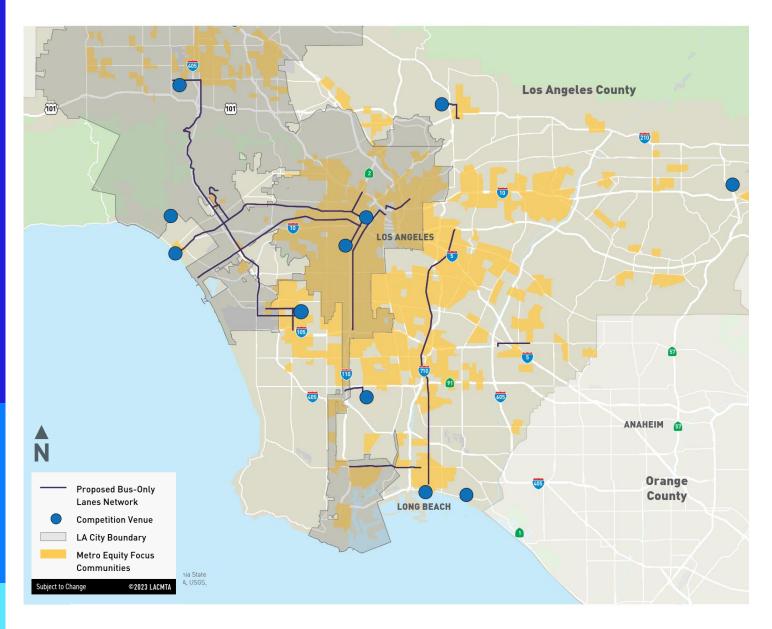
- How we arrived here
- Corridors evaluated
- Evaluation results
- Proposed phasing



How we arrived here

- Collaborated with the Bus Speed and Reliability Working Group
- Reviewed previous plans and studies
 - Metro BRT Vision and Principles Study
 - Metro NextGen Plan
 - San Gabriel Valley Council of Governments Transit Study
 - City of LA Mobility Plan 2035
- Collected data about existing conditions (desktop and in person)
- Developed an evaluation framework in collaboration with Metro Countywide Planning & Development and Metro Operations
- Designed typical proposed cross sections based on past Metro's experience implementing the City of LA Tier 1 NextGen bus-only lane corridors
- Evaluated corridors based on 7 themes, 18 measures, and varying scenarios with different weights

Corridors Evaluated



Luvis diction	Couniday	
Jurisdiction Carson	Corridor Avalon	
Carson	182nd/Albertoni	
	Alvarado	
City of LA	1 101 01 01 01 0	
City of LA	Cesar Chavez	
City of LA	Broadway	
City of LA	1st	
City of LA	Figueroa	
City of LA	Venice	
City of LA	Victory	
City of LA	Gayley	
City of LA	Westwood	
City of LA	Sepulveda	
City of LA	Veteran	
City of LA	Sunset	
City of LA, Beverly Hills,	Milahina	
Santa Monica	Wilshire	
City of LA, Beverly Hills,	Olympic	
Santa Monica	Otympic	
City of LA, Inglewood	Century	
Gateway Cities	Atlantic	
Inglewood	La Brea/ Hawthorne	
Inglewood	Arbor Vitae	
Long Beach	Pacific Coast	
Norwalk	Studebaker	
Norwalk	Imperial	
Pasadena	Holly	
Pasadena	Fair Oaks	
Pasadena	Seco/Mountain	
	To the state of th	

Scenario 1: Weighting from Initial Evaluation Results

ID	Theme	Evaluation Question	Scenario 1
1	Speed & Reliability	How much delay is there in the corridor?	
2	Implementation	How much of the corridor can physically accommodate bus only lanes?	
3	Implementation	How compatible would bus only lanes be with vehicular traffic demand in the corridor?	
4	Implementation	How much of the corridor is within the Metro NextGen Tier 1 bus network?	5.00%
5	Implementation	How much of the corridor is within the Los Angeles Mobility Plan 2035's Transit Enhanced Network (TEN)?	
6	Implementation	How politically viable are bus only lanes in the corridor?	5.00%
7	Equity	Does the corridor contain LA Metro Equity Focused Communities?	8.33%
8	Equity	Does the corridor contain US DOT Disadvantage Census Tracts?	
9	Equity	Is the corridor within an area of environmental justice?	
10	Connectivity	Does the corridor serve Games venues?	
11	Connectivity	Could the corridor serve as a contingency route for freeway Games Route Network travel?	
12	Connectivity	How connected is the corridor to other bus routes?	
13	Connectivity	How connected is the corridor to rail stations in 2026?	
14	Access	Does the corridor improve access to community assets?	3.00%
15	Access	How many people live in the corridor?	
16	Access	How many jobs are within the corridor?	
17	Environment	How is the air quality in the corridor?	3.00%
18	Safety	Does the corridor have a high concentration of traffic injuries?	3.00%
		TOTAL =	100.00%

Scenario 1	
Rank	Corridor Name
1	Alvarado
2	Cesar Chavez
3	Broadway
4	1st
5	Figueroa
6	Venice
7	Victory
8	Wilshire
9	La Brea/Hawthorne
10	Olympic
11	Studebaker
12	Century
13	Atlantic
14	Westwood
15	Sepulveda
16	Holly
17	Fair Oaks
18	Gayley
19	Veteran
20	Avalon
21	Imperial
22	Pacific Coast
23	Seco/Mountain
24	Arbor Vitae
25	Sunset
26	182nd/Albertoni

Scenario 2: Weighting Focused on Federal Funding Priorities

ID	Theme	Evaluation Question	Scenario 2
1	Speed & Reliability	How much delay is there in the corridor?	0.00%
2	Implementation	How much of the corridor can physically accommodate bus only lanes?	
3	Implementation	How compatible would bus only lanes be with vehicular traffic demand in the corridor?	0.00%
4	Implementation	How much of the corridor is within the Metro NextGen Tier 1 bus network?	5.00%
5	Implementation	How much of the corridor is within the Los Angeles Mobility Plan 2035's Transit Enhanced Network (TEN)?	5.00%
6	Implementation	How politically viable are bus only lanes in the corridor?	0.00%
7	Equity	Does the corridor contain LA Metro Equity Focused Communities?	15.00%
8	Equity	Does the corridor contain US DOT Disadvantage Census Tracts?	15.00%
9	Equity	Is the corridor within an area of environmental justice?	15.00%
10	Connectivity	Does the corridor serve Games venues?	0.00%
11	Connectivity	Could the corridor serve as a contingency route for freeway Games Route Network travel?	
12	Connectivity	How connected is the corridor to other bus routes?	0.00%
13	Connectivity	How connected is the corridor to rail stations in 2026?	
14	Access	Does the corridor improve access to community assets?	
15	Access	How many people live in the corridor?	15.00%
16	Access	How many jobs are within the corridor?	15.00%
17	Environment	How is the air quality in the corridor?	0.00%
18	Safety	Does the corridor have a high concentration of traffic injuries?	15.00%
		TOTAL =	100.00%

Scenario	Scenario 2	
Rank	Corridor Name	
1	Alvarado	
2	Broadway	
3	Cesar Chavez	
4	1st	
5	Figueroa	
6	Venice	
7	La Brea/Hawthorne	
8	Wilshire	
9	Olympic	
10	Westwood	
11	Atlantic	
12	Pacific Coast	
13	Victory	
14	Holly	
15	Gayley	
16	Fair Oaks	
17	Sunset	
18	Veteran	
19	Arbor Vitae	
20	Sepulveda	
21	Studebaker	
22	Century	
23	Imperial	
24	Seco/Mountain	
25	182nd/Albertoni	
26	Avalon	

	Cooperio 4	
Scenario Rank	Scenario 1	
	Corridor Name	
1	Alvarado	
2	Cesar Chavez	
3	Broadway	
4	1st	
5	Figueroa	
6	Venice	
7	Victory	
8	Wilshire	
9	La Brea/Hawthorne	
10	Olympic	
11	Studebaker	
12	Century	
13	Atlantic	
14	Westwood	
15	Sepulveda	
16	Holly	
17	Fair Oaks	
18	Gayley	
19	Veteran	
20	Avalon	
21	Imperial	
	Imperial Pacific Coast	
21	· ·	
21	Pacific Coast	
21 22 23	Pacific Coast Seco/Mountain	

Scenario 3: Weighting Focused on Implementation

ID	Theme	Evaluation Question	Scenario 3
1	Speed & Reliability	How much delay is there in the corridor?	0.00%
2	Implementation	How much of the corridor can physically accommodate bus only lanes?	20.00%
3	Implementation	How compatible would bus only lanes be with vehicular traffic demand in the corridor?	20.00%
4	Implementation	How much of the corridor is within the Metro NextGen Tier 1 bus network?	20.00%
5	Implementation	How much of the corridor is within the Los Angeles Mobility Plan 2035's Transit Enhanced Network (TEN)?	20.00%
6	Implementation	How politically viable are bus only lanes in the corridor?	20.00%
7	Equity	Does the corridor contain LA Metro Equity Focused Communities?	0.00%
8	Equity	Does the corridor contain US DOT Disadvantage Census Tracts?	0.00%
9	Equity	Is the corridor within an area of environmental justice?	0.00%
10	Connectivity	Does the corridor serve Games venues?	0.00%
11	Connectivity	Could the corridor serve as a contingency route for freeway Games Route Network travel?	0.00%
12	Connectivity	How connected is the corridor to other bus routes?	0.00%
13	Connectivity	How connected is the corridor to rail stations in 2026?	0.00%
14	Access	Does the corridor improve access to community assets?	0.00%
15	Access	How many people live in the corridor?	0.00%
16	Access	How many jobs are within the corridor?	0.00%
17	Environment	How is the air quality in the corridor?	0.00%
18	Safety	Does the corridor have a high concentration of traffic injuries?	
			100.00%

Scenari	Scenario 3		
o Rank	Corridor Name		
1	Cesar Chavez		
2	Venice		
3	Broadway		
4	Alvarado		
5	Wilshire		
6	Figueroa		
7	Olympic		
8	Victory		
9	Sepulveda		
10	La Brea/Hawthorne		
11	Westwood		
12	Century		
13	1st		
14	Atlantic		
15	Studebaker		
16	Gayley		
17	Imperial		
	Fair Oaks		
40	Pacific Coast		
18	Seco/Mountain		
	Sunset		
	Veteran		
23	182nd/Albertoni		
24	Avalon		
25	Arbor Vitae		
26	Holly		

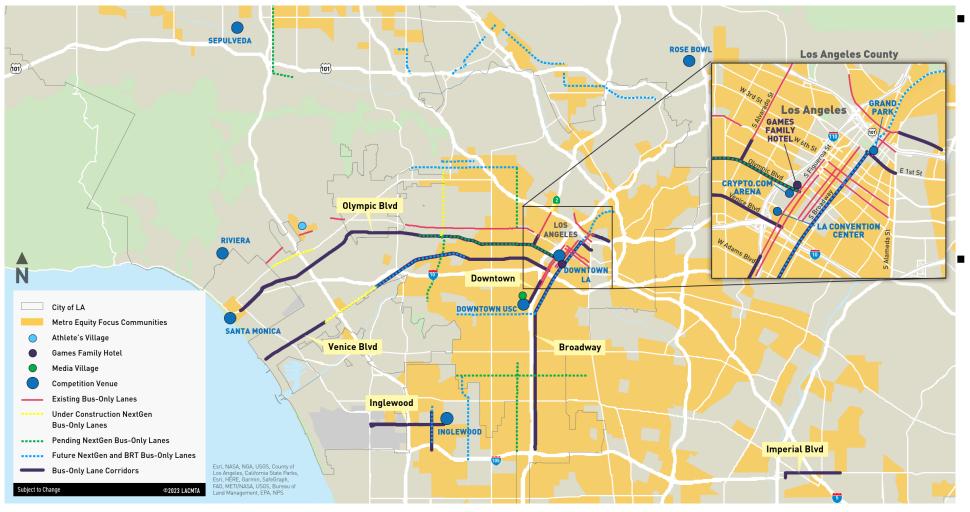
Scenario	Scenario 1	
Rank	Corridor Name	
1	Alvarado	
2	Cesar Chavez	
3	Broadway	
4	1st	
5	Figueroa	
6	Venice	
7	Victory	
8	Wilshire	
9	La Brea/Hawthorne	
10	Olympic	
11	Studebaker	
12	Century	
13	Atlantic	
14	Westwood	
15	Sepulveda	
16	Holly	
17	Fair Oaks	
18	Gayley	
19	Veteran	
20	Avalon	
21	Imperial	
22	Pacific Coast	
23	Seco/Mountain	
24	Arbor Vitae	
25	Sunset	
26	182nd/Albertoni	

Top Performers

Scenario 1 Rank	Corridor Name	Primary Purpose	Package
1	Alvarado	Legacy	Downtown LA
2	Cesar Chavez	Legacy	Downtown LA
3	Broadway	Legacy	Broadway
4	1st	Legacy	Broadway
5	Figueroa	Legacy	Downtown LA
6	Venice	Legacy	Venice
7	Victory	Games	Sepulveda
8	Wilshire	Games	UCLA
9	La Brea/Hawthorne	Legacy	Inglewood
10	Olympic	Legacy	Olympic
11	Studebaker	Legacy	Norwalk
12	Century	Games	Inglewood
13	Atlantic	Legacy	n/a
14	Westwood	Games	UCLA
15	Sepulveda	Games	Sepulveda
16	Holly	Games	Pasadena
17	Fair Oaks	Games	Pasadena
18	Gayley	Games	UCLA
19	Veteran	Games	UCLA
20	Avalon	Games	Carson
21	Imperial	Legacy	Norwalk
22	Pacific Coast	Games	n/a
23	Seco/Mountain	Games	Pasadena
24	Arbor Vitae	Games	Inglewood
25	Sunset	Games	UCLA
26	182nd/Albertoni	Games	Carson

- Identified the primary purpose of each corridor to help prioritize legacy
- Three packages performed well
 - Broadway
 - Downtown LA
 - Inglewood (La Brea/Hawthorne and Century)
- Two standalone corridors ranked in the top 10
 - Venice (#6)
 - Olympic (#10)
- Additional package identified as a key link
 - Norwalk

Map of Proposed 2028 Games MCP Bus Only Lane Corridors



Six Proposed Corridors

- 1. Inglewood package
- 2. Broadway
- Downtown LA package
- 4. Venice
- 5. Olympic
- 6. Norwalk
- Alignment with pending and future NextGen and BRT bus-only lanes
 - Broadway (northern segment)
- Venice (central segment)
- Olympic (eastern segment)
- Hawthorne/La Brea