ATTACHMENT B

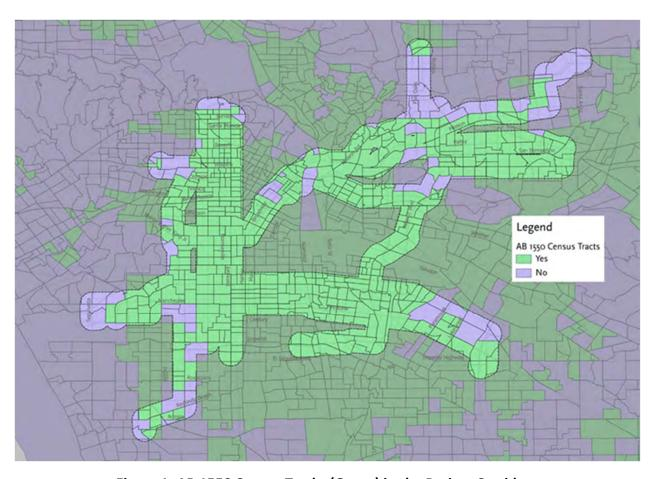


Figure 1: AB 1550 Census Tracks (Green) in the Project Corridors

ATTACHMENT B

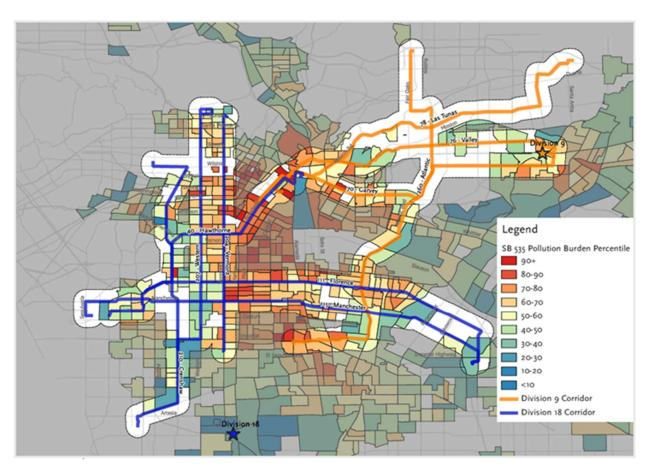


Figure 2: Census Tract Pollution Burden Percentile in the Project Corridors

ATTACHMENT B

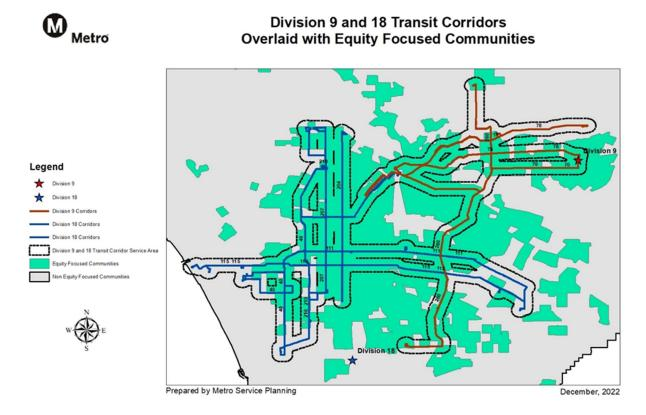


Figure 3: EFC Overlay Map