

INVENTORY OF METRO PROPERTY FOR TEMPORARY HOUSING OF HOMELESS

COUNTYWIDE PLANNING & DEVLOPMENT REAL ESTATE—ASSET MANAGEMENT

May 9, 2018

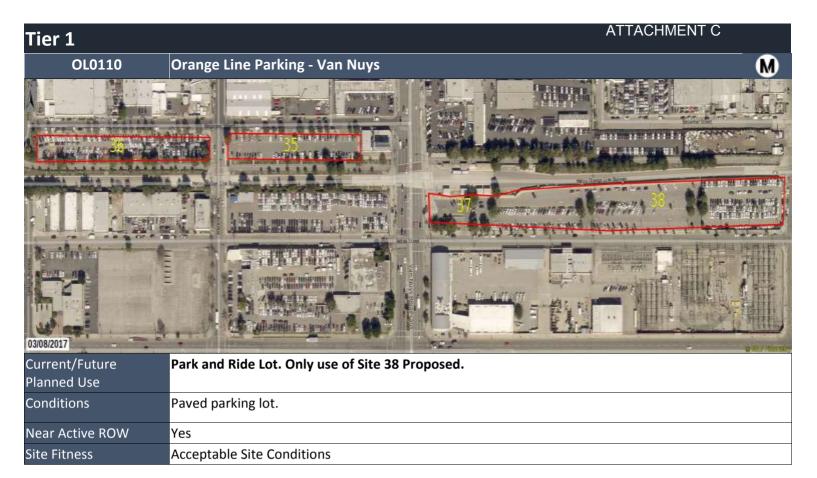
Index of Location Tier(s)

	DISTANCE TO METRO STATION	CAR/RV PARKING	AMBULOTORY (ON FOOT)	SERVICE SITE
Tier 1	Adjacent	NO	NO	YES
Tier 2	Radius Less than 1 Mile	YES	YES	YES
Tier 3	Radius Greater than 1 Mile	YES	NO	YES

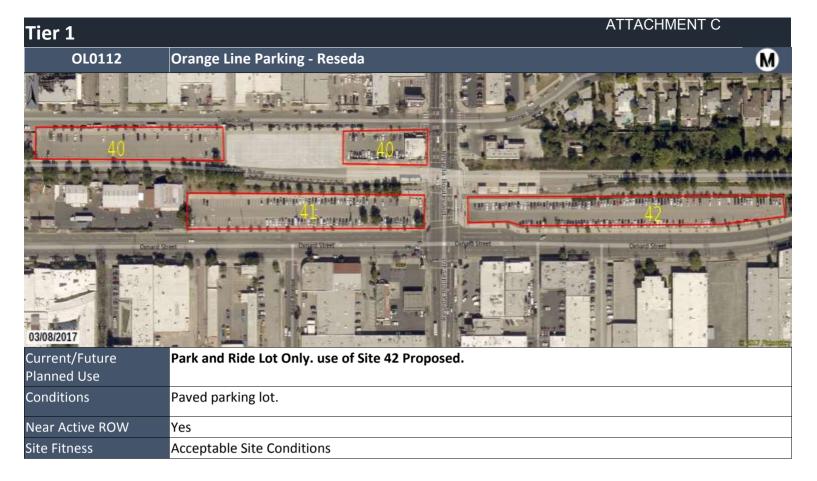
Inventory by Jurisdiction and Neighborhood

Parking

Parking			
City	Location Name	Unit of Measure	Approximate Size
Los Angeles	Orange Line Parking - Van Nuys	Parking Space	293
Los Angeles	Orange Line Parking - Sherman Way	Parking Space	157
Los Angeles	Orange Line Parking - Reseda	Parking Space	104
		Total	554
Inactive R.C	D.W./Vacant Land		
City	Location Name	Unit of Measure	Approximate Size
Los Angeles	Valley Subdivision	SQFT.	34,000
Los Angeles	Division 6 Site - Venice Beach	SQFT.	136,157
		Total	170,157

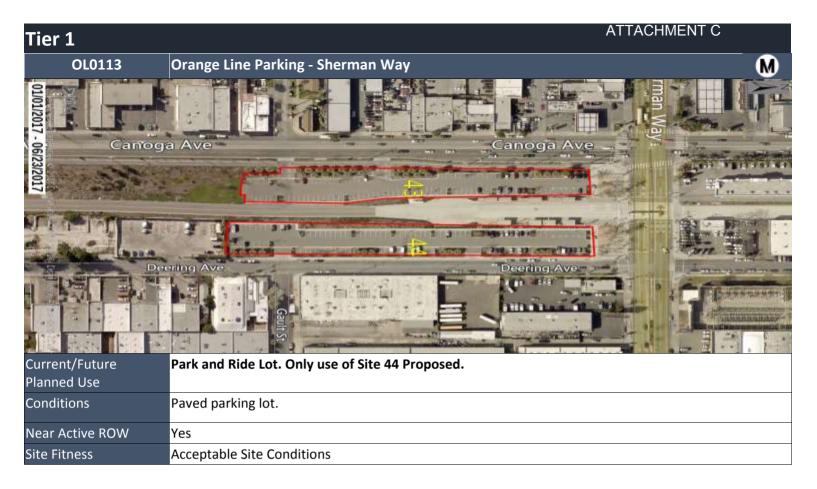


ID	Street Number	City	Homeless Services	UOM	Size
38	SE 6050 Van Nuys Blvd.	Los Angeles	None in immediate area.	Parking Space	293



ID	Street Number	City	Homeless Services	UOM	Size
42	18450 Oxnard St.	Los Angeles	None in immediate area.	Parking Space	157

10tai 157	Total	157
-----------	-------	-----

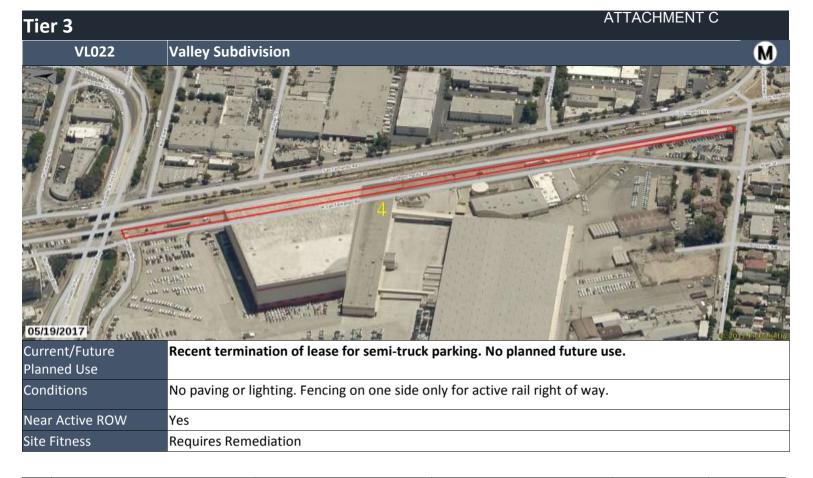


ID	Street Number	City	Homeless Services	UOM	Size
44	7119 Deering Ave.	Los Angeles	None in immediate area.	Parking Space	104

Total	104



ID	Street Number	City	Homeless Services	UOM	Size
61	100 Sunset Ave.	Los Angeles	Within 1-mile.	SQFT.	136,157
		-			



ID	Street Number	City	Homeless Services	UOM	Size
4	San Fernando Rd. between Colorado Blvd. and Goodwin Ave.	Los Angeles	None	SQFT.	34,000