

Rail/BRT Line Name Research



Executive Management Committee 11.15.18

We've gotten public feedback in two primary ways

Focus Groups

Provides:

- Foundational insights to help inform online survey and staff recommendation
- Pros/cons of each option and hypotheses to test further
- Initial read on public opinion
- Input from harder-to-survey audiences:
 - Visually impaired
 - Non-English speakers

Public Survey

Provides:

- Assessment of perceived easeof-use of naming options
- Robust sample
- Input from wide range of demographic and geographic groups



We tested four common naming options

Colors & Numbers	Colors & Letters	Colors Only	Some Colors, Some Areas
1	A	Blue Line	Blue Line
2	B	Red Line	Red Line
3	C	Green Line	Green Line
4	D	Purple Line	Purple Line
5	(E)	Gold Line	Gold Line
6	F	Orange Line	Orange Line
7	G	Silver Line	Silver Line
9	K	Olive Line	LAX/South Bay Line 🕒
10	L	Aqua Line	Arroyo Verdugo Line 🔼
11	N	Brown Line	North San Fernando Valley Line N
12	Q	Lime Line	Sepulveda Line (S)
13	R	Lavender Line	Vermont Line V
14	S	Pink Line	West Santa Ana Line W

Order of options was randomized



Key Focus Group Findings

- Riders and Potential Riders think the way the lines are named is important.
- Naming consistency across the system is one of the most important factors.
 - Hence the Some Colors, Some Areas option is the least preferred.
- General consensus is that we should make a change sooner rather than later, so everyone gains comfort with it before we add many more lines.
- Most would be satisfied with either Numbers or Letters.
- Readability matters to many.
 - Some mentioned difficulty telling colors apart e.g. Red vs. Orange
 - Many felt the added point of reference of Letters or Numbers gave more certainty when following signage
- Some (including frequent riders) are confused by the "E" on the light blue dot for the Expo Line and think it stands for "East," "Express" or "Extension."







Focus Group Findings – Pros & Cons

	Colors & Numbers	Colors & Letters	Colors Only	Some Colors, Some Areas
Pros	 Consistent Simple Intuitive to many Second point of reference Makes map clearer at end points and transfer points Preferred by Korean group More universal for users of non-Roman alphabet languages 	 Consistent Simple Intuitive to many Second point of reference Makes map clearer at end points and transfer points 	 Consistent Similar to current system Simple Preferred by Spanish- dominant speakers 	 Continuation of current system For some lines, gives a sense of where the line goes
Cons	 Different from current system Conflicts with bus numbers Conflicts with platform numbers 	 Different from current system Some people try to associate letters with places or color names Letters often have meaning (H=Hospital, E=East, etc.) More difficult for people whose languages don't include the Roman alphabet/lack English literacy 	 Can be hard to distinguish between similar colors; color blindness Only one point of reference Hard for quick references when catching a train/bus Multiple terms for the same color (i.e., aqua, sky blue, light blue, turquoise, etc.) Colors are "just words" to those born blind 	 Inconsistent, which goes against key user need Some names are too long to say Hard for quick references when catching a train/bus







Online Survey Methodology & Sample

Who We Surveyed

How We Reached Them

Total of 3,456 respondents

Los Angeles County Residents: Metro Riders, n=2,293

 Mirroring On-Board Survey demographic proportions

Potential Riders, n=834

Mirroring Census demographic proportions minus
 Metro Rider demographics

Potential Visitors

Non Los Angeles County Residents, n=329

 Self-identified travelers from across the United States and in over 30 countries

Top States	Top Countries			
New York	UK	Taiwan		
Illinois	Canada	Spain		
San Diego	Italy	Ukraine		
Colorado	France	Germany		
Massachusetts	Brazil	India		
Pennsylvania	Argentina	Venezuela		
Tennessee	Australia	Colombia		
Texas	Israel	Hong Kong		
Virginia	Hungary	Poland		
	Belgium	Slovakia		
	Portugal	Japan		

Facebook & Metro.net Advertisements to Online Survey, n=3,225

Targeted to:

- Riders and Potential Riders
- English & Spanish Speakers
- 7 LA County Regions

Face-to-Face Pop-Ups, n=231

- 10 events across county
- In English & Spanish



Surveys were completed across Los Angeles County

Survey results were weighted to mirror population ratios of regions





Survey Structure & Contents

Objective: Assess perceived ease-of-use of four naming options

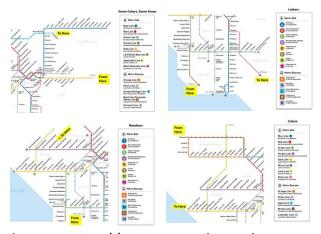
Section	Question(s)	Purpose	
1. Set Context	Introduce 2028 Rail & Busway Map	 To inform and level-set 	
1. Set Context	Introduce 4 Naming Options	10 IIIIOITII aliu level-set	
2. Familiarize	Rate Ease of Giving Directions Using Naming Options	To get respondents to 'simulate' using the system	
	Rate Ease of Station Signage Navigation	the system	
3. Summarize	Rate Overall Ease-of-Use	To provide an overall summary rating	
4. Explain	Why Rated Each Option	 To help understand ratings Ensure no additional considerations have been overlooked 	
5. Profile	Demographics, Geography, Metro Riding Frequency	 To ensure we survey appropriate balance of demographics To assess similarities/differences between groups 	



Overview of three main survey questions

EASE OF GIVING DIRECTIONS


Based on the **[NAMING OPTION]** line names, how easy would it be to give a friend directions from **[LOCATION]** to **[LOCATION]**?



4 routes rotated between naming options

SIGNAGE EASE-OF-USE

Imagine you were rushing to catch a train and only had a second to glance up at a sign to see which way to go. For each sign shown below, how easy would it be to determine which way to go?



Order of naming options was randomized

OVERALL EASE-OF-USE

How easy or difficult do you think it would be to find your way around on Metro using each of the following naming options?



Order of naming options was randomized

- O Very easy
- O Somewhat easy
- O Neither easy nor difficult
- O Somewhat difficult
- O Very difficult





Survey Results



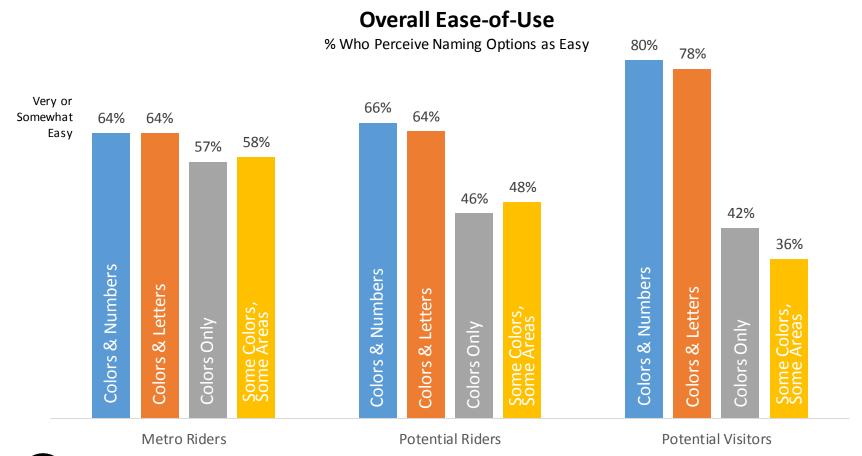
Important Analysis Considerations

- A 1-2% difference is, for all intents and purposes, a tie.
 - While there is a robust sample size, when projecting the results out to the population, there
 could be some variance of about 1-2% points
- Key subgroups have unique experiences that influence their responses.
 - Riders are more comfortable than other groups with existing approaches of Colors Only and Some Colors, Some Areas
 - Riders rate Colors Only and Some Colors, Some Areas higher than Potential Riders.
 However, Letters and Numbers are still seen as easiest.
 - Potential Visitors aren't familiar with the current system and will learn the naming convention
 - Potential Visitors can skew towards a certain language or experience with transit line names. As such, results should be considered with caution.
- A naming convention should consider how Riders, Potential Riders, and Potential Visitors rate the options.
 - Potential Riders are the largest audience



Regarding Overall Ease-of-Use, Colors & Numbers and Colors & Letters are perceived as easiest across the three groups

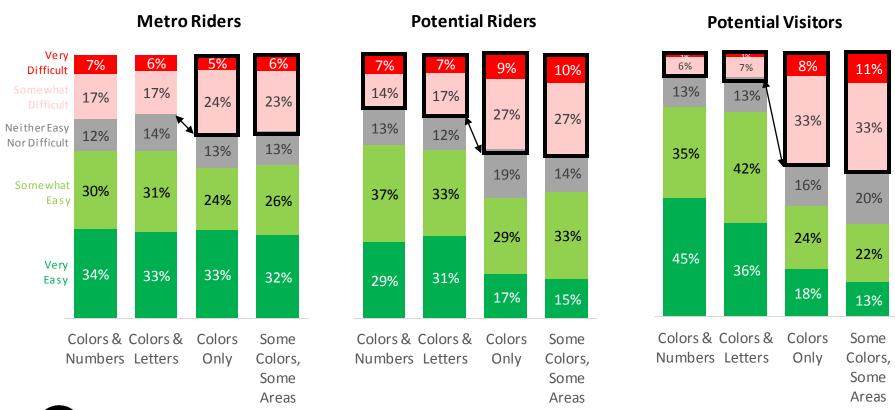
• For those less familiar with the current system, Numbers and Letters are even more of the clear choice





Colors Only and Some Colors, Some Areas have greater perceived difficulty across all groups

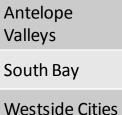
Overall Ease-of-Use





Overall, Colors & Numbers and Colors & Letters are consistently rated as easier across all demographic and geographic groups

Regions	Ethnicity	Transit Usage	Income Ranges	Age Ranges	Gender
Central LA	African American	Metro Riders	Less than \$35k	18-34	Females
Gateway Cities	Asian	Potential Riders	\$35-\$49.9k	35-54	Males
San Fernando Valley	Latino/Hispanic • English-Dominant • Bilingual • Spanish-Dominant	Potential Visitors	\$50-\$74.9k	55+	
San Gabriel Valley	Caucasian		\$75k or more		
Santa Clarita &					





In their own words... Why is Colors Only rated as more difficult?

Because I'm colorblind and using colors is very difficult for me.

The similarity
between some pairs
of colors is absolutely
maddening, especially
for lines that cross
each other.

Even the best of us would have difficulty distinguishing olive from green and lime from yellow at a glance

Colors only are very confusing for me. I only know basic colors.

Monthly Rail Rider Mar Vista Potential Rider Brentwood Monthly Rail Rider, Redondo Beach Daily Bus & Rail Rider
Downtown



In their own words... Why is Some Colors, Some Areas rated as more difficult?

When I hear the San Fernando line...I think of the city and my first thought, is "Oh no I don't want to go that way!"

Area and other names take longer to say, harder to keep track of, and are less friendly to tourists.

With a mixture it's more difficult to figure out how to refer to a line and a direction.

Area names are arbitrary, and not intuitive even though I have lived in LA County for 5 years.

It should be consistent. To mix colors and destinations is confusing.

20 year Gold Line #30 Bus Rider

Potential Rider Long Beach

Frequent Bus & Rail Rider
West Hollywood

Frequent Rider Hollywood

Occasional Rail Rider SF Valley



In their own words... Why Colors & Letters or Colors & Numbers?

Numbers and letters are just so much faster to relay directions.

It's easier to determine the correct line when the color is reinforced by some other signifier, like a letter.

I live in China and know how difficult it is to get around when you cannot read/understand signs. A combination of letters or numbers along with colors makes it really simple.

I've used systems in North American cities and in Europe. I've found for myself that the simpler naming system is the easier it is to use.

Numbers and letters are much easier to memorize, see, hear, etc.

Montecito Heights

Frequent Rider Weekly Rail Rider Azusa

Potential Visitor China

Frequent Bus Rider Mar Vista

Frequent Rail Rider DTLA



In their own words... Why Letters over Numbers?

If you say 'the 5' and 'the 10', people will probably think you are talking about the freeways.

Letters are easy and common in different cities. Numbers are also easy but can be confused with the bus numbers.

I've often
defaulted
numbers to
platform numbers,
so using colors
and numbers for
line names could
be confusing.

I think the letters and colors do a good job of separating the Metro rail and BRT lines from the bus network.

When lines have letters and not numbers, it is easier and avoids confusion when explaining how many stops to take on each line.

Frequent
Rail/Bus Rider
Westwood

Potential Rider Windsor Hills Occasional Rider Norwalk Occasional Rider Van Nuys Frequent Rider Hollywood



Some Current Riders are not excited about change, but many say they'll adapt, particularly with good education

Regardless, LA will get used to whatever system is used just make sure you have a very long and thoughtful public service campaign to educate users.

While those of us who rely on the Metro will learn whatever you toss our way, the rest that live for their cars and traffic need to be pampered.

I think with learning any new system there will always be difficulty but over time most can adapt. Well, honestly as humans we adjust to most situations so whatever we are presented with we will learn.

Rider South Pasadena Frequent Bus Rider Lawndale

Potential Rider Glendale Bi-Weekly Rail Rider Carson



Staff Recommendation

- Color and Letter-based naming convention for rail and bus rapid transit lines
 - Consistency
 - Second identifier
 - No confusion with numbering of bus system and rail station platforms
 - Ample letters to accommodate future lines
 - Letter assignment will follow chronology of line openings
 - Makes map clearer at end points and transfer points
- Phased implementation plan
 - Blue Line transitions first during New Blue Improvements Project
 - Rest of the rail/BRT system transitions with the opening of the Crenshaw/LAX Line
 - When Regional Connector Project is complete, only the Gold Line letter will change
 - Expo/Gold Line one-seat ride can be the E Line and gold color on the map
 - Blue/Gold Line one-seat ride can be the A Line and blue color on the map
 - Total cost: \$8.9 million





Appendix



2018 Focus Group Methodology

 Various locations and recruitment criteria to reflect some of the diversity of current and potential Metro riders

Date	Location	Group Type
August 22	Sherman Oaks	English-Speaking Potential Riders
August 25	Downtown LA	English-Speaking Metro Riders
August 25	Downtown LA	Spanish-Speaking Metro Riders
August 28	Mid-City	English-Speaking Visually-Impaired Residents
August 28	Koreatown	Korean-Speaking Residents



Focus Group Votes

First Choice for Naming Convention after All Information

	Colors	Letters	Numbers	Combination
English-Speaking Non-Riders	2	3	5	0
English-Speaking Metro Riders	2	4	3	1
Spanish-Speaking Metro Riders	5	1	4	0
English-Speaking Visually-Impaired Riders	1	3	0	3
Korean-Speaking Residents	0	0	10	0
Total	10	11	22	4



Field Research Format & Methodology



Date	Location	Event/Area
October 9	Blue Line	Green Rides Expo Metro Pop-Up
October 12	Expo LA	LAFC Game
October 15	Blue Line	Care Harbor LA
October 16	Downtown LA	Taco Tuesday at The BLOC
October 16	North Hollywood	North Hollywood Station
October 19	Boyle Heights	Mariachi Plaza
October 20	Expo Westside	Grant Elementary School Fall Festival
October 25	Downtown LA	Union Station
October 26	Downtown LA	Older Adults Transportation Expo
October 26	Pasadena	UCLA Game Day at Del Mar Station



Field Research Format & Methodology









Latino and other ethnicities give a slight edge to Numbers.

Overall Ease-of-Use

% Who Perceive Naming Options as Easy

